Exhibit Explorers 3rd-5th Grade Student Activity Guide

Dear Parents,

Use this quide to help your student deep dive into an exhibit. These activities will help students to further explore the objects and information in the galleries. We encourage completing no more than a couple pages during a visit instead of **the entire packet.** Once back at home, use this guide as a way for your student to share out their discoveries.

Best. NHMU Field Trip Team

Rio Tinto Center | University of Utah



Past Worlds 🐛

Ceratopsian Wall			
Find a ceratopsian on the wall and draw it similar to one other ceratopsian? How is i examples. Why do you think they are diffe	it different from o		•
Prehistoric Animals			
An adaptation is a physical trait or a behavior one animal and draw two adaptations	•	•	
this animal?			

Great Salt Lake 🎻


Can you see the Great Salt Lake out of the window? If no, why not? If yes, what does the lake look like today?						
A map of tl	A map of the Great Salt Lake is shown on the floor. What do you notice about the map?					
	etlands game. Draw your observations below. What does the game show of wetlands?	you about the				

Talk together: What are the differences between the Shoreline and Wetland environments? Why are they both important for plants and animals, including humans?

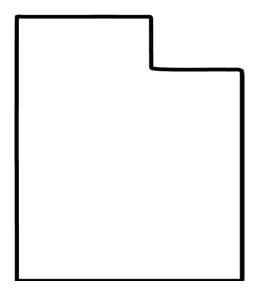
First Peoples **A**

Footwear

In the center of the room is a display table that shows footwear. Choose two shoes and compare and contrast. Draw both shoes. Use arrows to label the differences.



Based on your observations, what environment were these shoes made for? What do you think they are made of?



Explore the maps on the wall to find out where people lived in Utah during different time periods. Mark on the map the sections of Utah where people often lived.

Talk together: Why do you think some natural places might be more welcoming to people? What do humans need to survive?

Name:			

Land _

Rock Cycle

The diagram of the Rock Cycle on the wall shows look change. Find a rock on the wall that you like and recolor, texture, grain/particle size, and more.	how rocks go through cycles of formation and record your observations below. Be sure to include
Colorado Plateau	Analyze the soils of the Colorado Plateau by the erosion table. Look for plant material in the soil. Use the books to identify one of the plants in the soil. Write an interesting fact about this plant below and then draw a picture of the plant.

Name:			



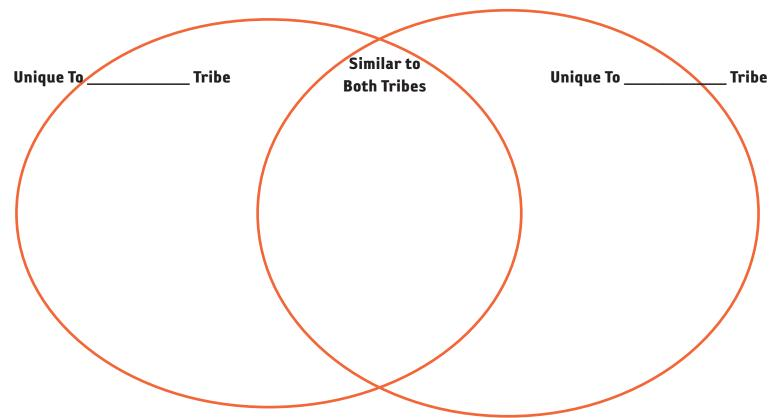
Habitat Dioramas - Alpine, Montane Forest, Cold Desert, and Hot Desert

	hort story (3-5 sentences) about how an anima
urvives in its habitat. Include at least two adapta	ations that help it survive!
What adaptation would you like to have? Why? D	Oraw yourself with this adaptation.

Native Voices

This gallery celebrates the traditions of the Tribal Nations of Utah. Today's Tribal Nations and communities are vibrant and incredibly diverse, and each Tribe has a distinct and unique heritage.

The tradition of carrying infants in a cradleboard has been practiced for generations, and each cradleboard reflects the beliefs and values of the people that use it. Compare the different cradleboards from different Tribal Nations. How are they similar and different? **Use the Venn**Diagram to compare cradle boards from two different Tribes.



Look at the different patterns. Each pattern has a meaning or tells a story. Draw a pattern that you would put on a cradleboard to represent your family and culture.